## CHESTER COMMONS SHOPPING CENTER



A Walmart Supercenter With 24,750sf Retail Space For Lease

Fletcher Bright Company 423·755·8830 Meyers Brothers Properties LLC 404.252.1499

A Bright-Meyers Development Project

## CHESTER COMMONS CHESTER, SC

#### DON'T MISS THIS OPPORTUNITY TO HAVE A PRESENCE IN THIS AMAZING MARKET!

- New shopping center featuring a Wal-Mart with 24,750sf of retail space for lease
- Located on the JA Cochran Bypass
- Close proximity to Columbia, SC and Charlotte, NC

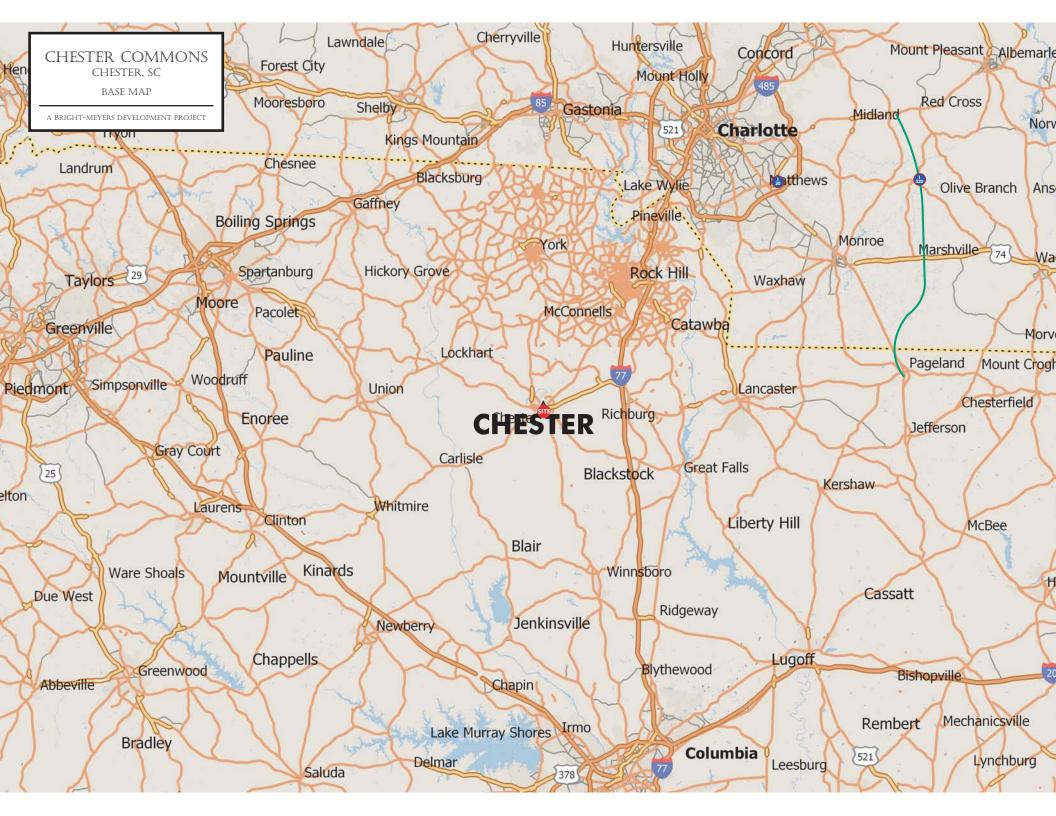
For Leasing Information Call:

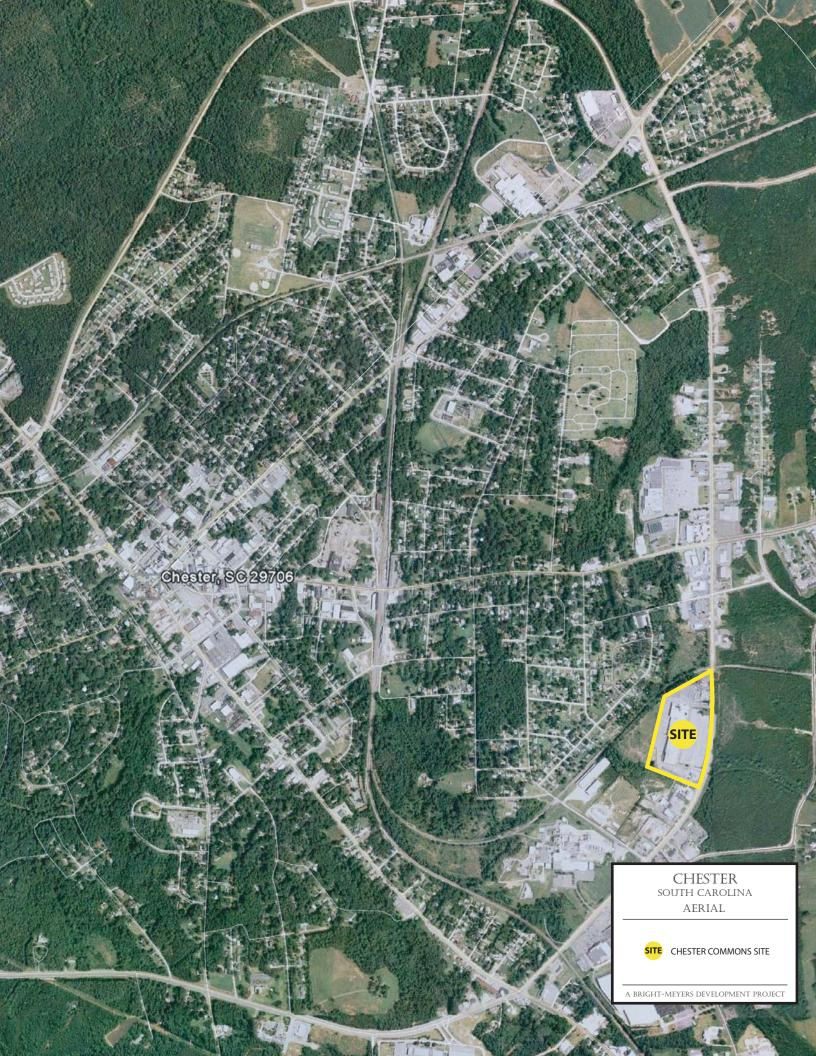
### 800-446-3289

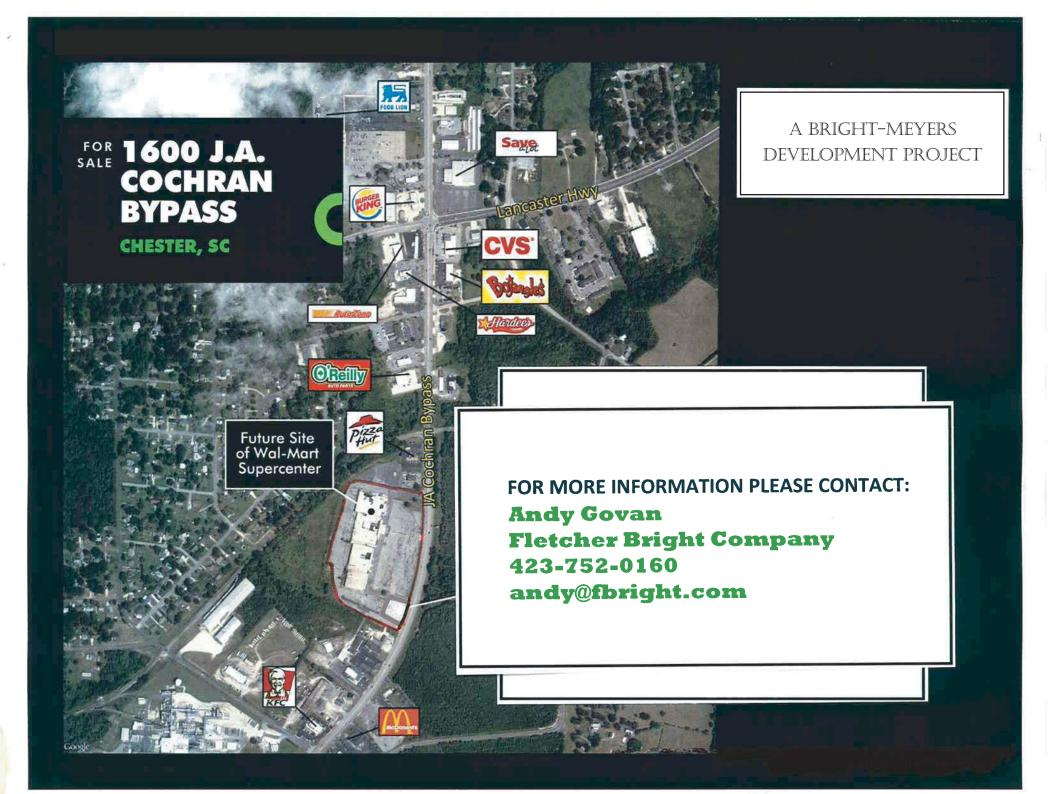
A Bright-Meyers Development Project

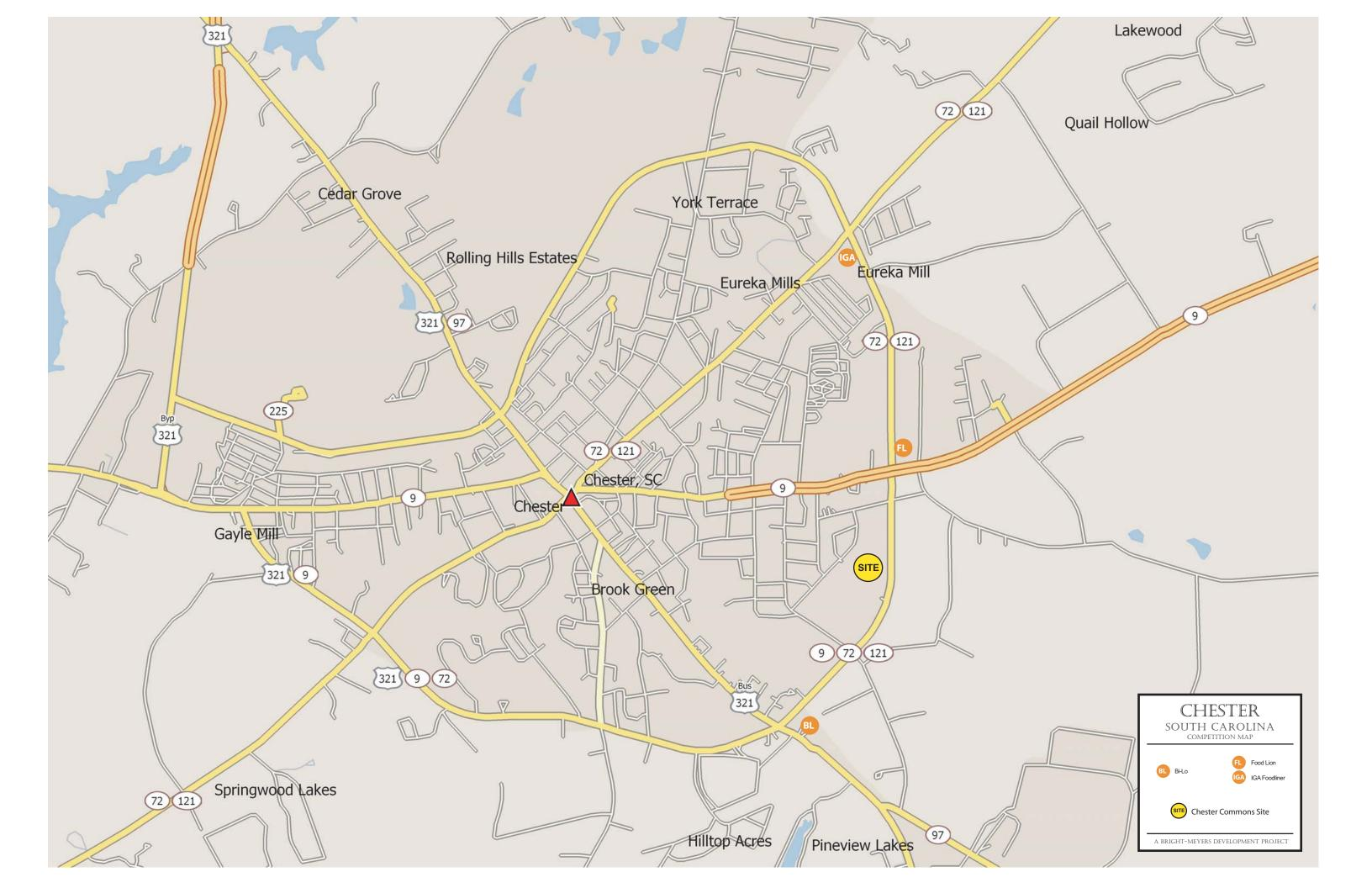
The Fletcher Bright Company Meyers Brothers Properties, LLC

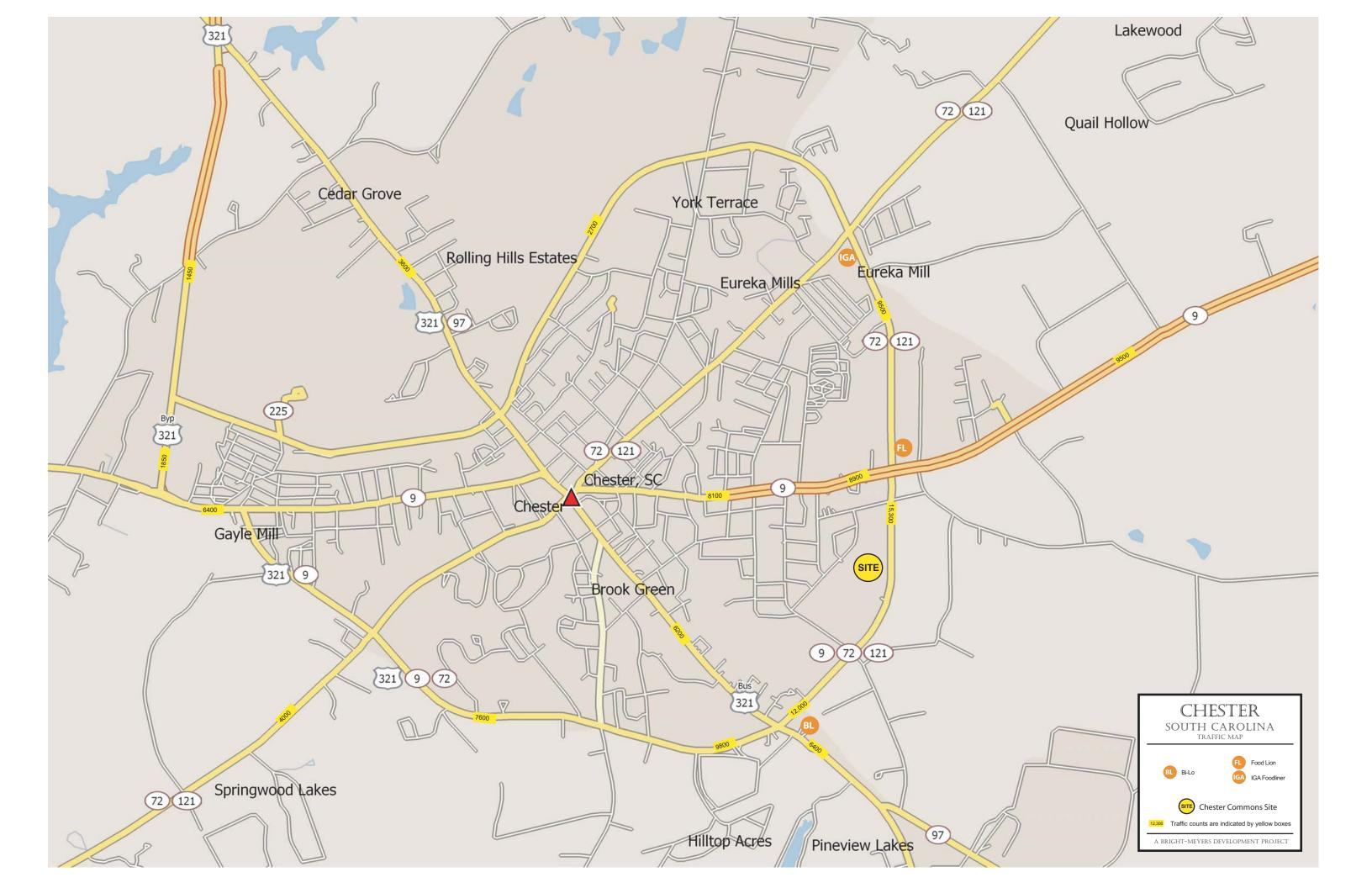
\* The information contained in this brochure has been obtained from sources we believe to be reliable. However the developer makes no warranty or representation regarding the accuracy of the information.









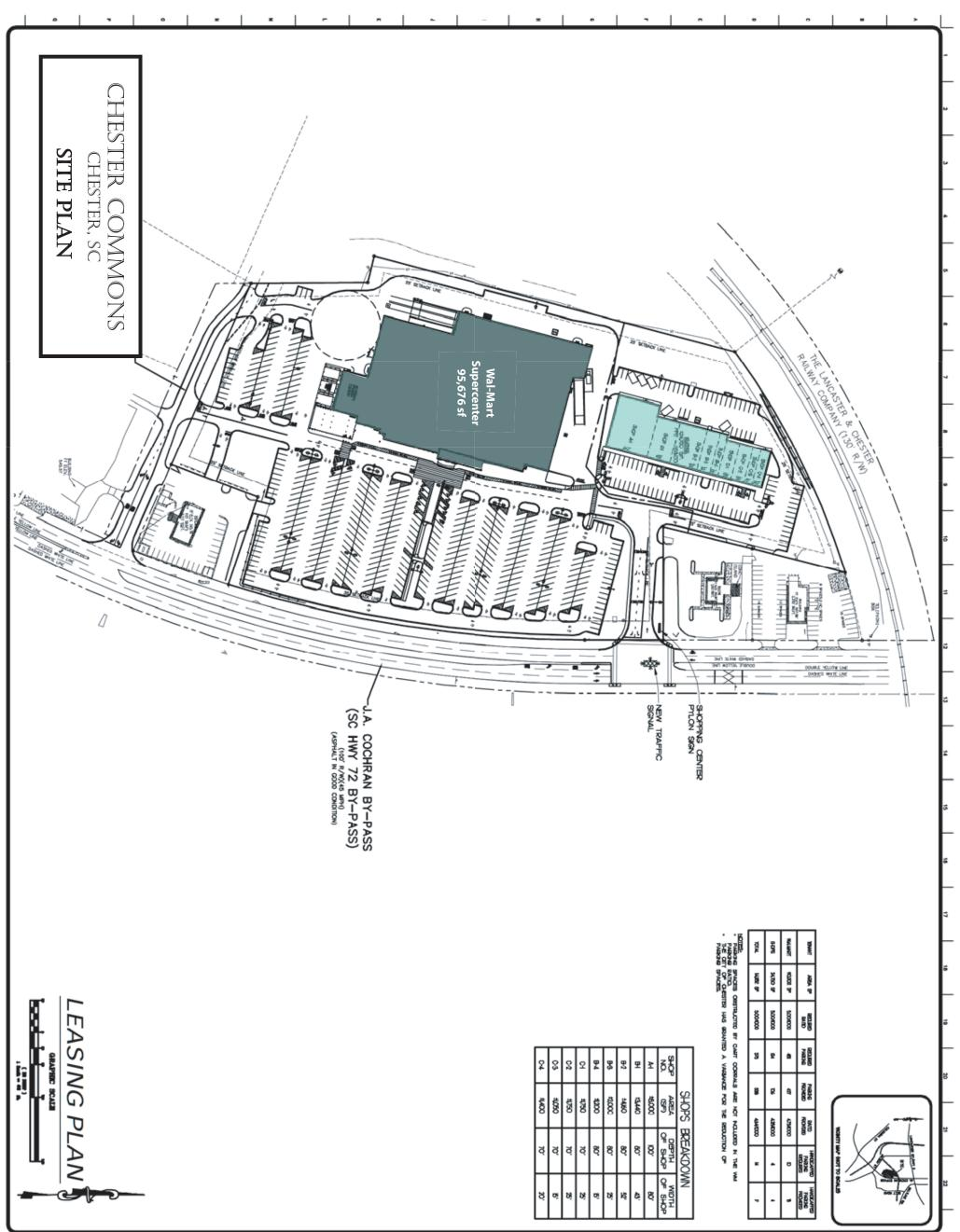


# CHESTER, SC

#### SITE DEMOGRAPHICS

|                    | 2 Mi Ring | 3 Mi Ring | 5 Mi Ring |  |
|--------------------|-----------|-----------|-----------|--|
| 2012 Population    | 9,980     | 11,521    | 14,274    |  |
| 2000 Population    | 11,527    | 13,046    | 15,814    |  |
| 2012 Households    | 3,903     | 4,480     | 5,559     |  |
| 2012 Avg HH Income | \$37,076  | \$37,682  | \$39,840  |  |

Coordinates: 34.7046, 81.2141



| LS AGE 7                     | 8      | g       | 8       | PORCH<br>DEBIN          |
|------------------------------|--------|---------|---------|-------------------------|
| OT NOLLOED                   | 444000 | 4384000 | 4734000 | CUNS<br>CUNS            |
| LS ARE NOT NOLLOED IN THE WM | ×      | •       | Ð       | PARCEN IN CONTROL       |
|                              | 7      | •       | 3       | PARKA<br>PARKA<br>PARKA |
|                              |        |         |         |                         |

| - | #050 | \$1750 | 4750 | oot⊧ | 000t# | 090r≓ | 13,440          | 000% | AREA<br>(SP)    | SHOPS   |  |
|---|------|--------|------|------|-------|-------|-----------------|------|-----------------|---------|--|
| * | 70°  | 70'    | '0r  | ,08  | .08   | ,08   | :0 <del>0</del> | :00  | o⊢s ⊒o<br>Huada | BREAKDO |  |
| ş | Dį.  | 25     | 28   | 6    | Dğ    | 22    | 43              | 80;  | OF SHOP         | MN      |  |
|   |      |        |      |      |       |       |                 |      |                 |         |  |



#### This is a preliminary site plan subject to modification by the developer.

The City of Chester is the County seat of Chester County and is situated in the Piedmont section of South Carolina about 180 miles inland from the Atlantic Ocean and South Carolina's beautiful beaches. To the northwest, approximately two hours drive by car, lie the Blue Ridge Mountains filled with scenic beauty and having the highest peaks east of the Rocky Mountains.

The City came into existence as a governmental center about 1795 when a state commission seeking a location for the courthouse for the Chester judicial circuit chose the site for its first courthouse. Shortly after 1800 the town was described as having grown to contain about thirty houses. By 1825 the town had about sixty houses.

The Columbia-Chester railroad line was completed in 1851 and provided impetus to the growth of the town. Following the civil war, Chester became the hub of a radiating network of railroads. With the expansion of agricultural activities and the development of the textile industry in the area, Chester became a thriving commercial center.

**Climate:** The Chester County area offers residents a temperate climate that allows for year-round outdoor activities. The region's normal summer humidity is 74% and yearly morning humidity averages 83%, 54% during evening hours.